## ST. TAMMANY PARISH COUNCIL

ORDINANCE	
ORDINANCE CALENDAR NO: 4728	ORDINANCE COUNCIL SERIES NO:
COUNCIL SPONSOR: GOULD/BRISTER	PROVIDED BY: : PLANNING
INTRODUCED BY: MR. GROBY	SECONDED BY: MR. TANNER
ON THE 2 DAY OF FEBRUARY, 2012	
AN ORDINANCE AMENDING THE OFFICIAL ZONING MAP OF ST. TAMMANY PARISH, LA, TO RECLASSIFY A CERTAIN PARCELOF LAND LOCATED ON THE EAST SIDE OF LABARRE STREET, NORTH OF FOY STREET, IN SQUARE 261, TOWN OF MANDEVILLE, AND WHICH PROPERTY COMPRISES A TOTAL 17,551 SQ.FT. OF LAND MORE OR LESS, FROM ITS PRESENT A-4 (SINGLE-FAMILY RESIDENTIAL DISTRICT) TO AN A-4A (SINGLE-FAMILY RESIDENTIAL DISTRICT). (WARD 4, DISTRICT 10) (ZC11-12-099)	
with law, <u>Case No. ZC11-12-099</u> , has recommer Louisiana, that the zoning classification of the about	Parish of St. Tammany after hearing in accordance ided to the Council of the Parish of St. Tammany, ever referenced area be changed from its present A-4 ingle-Family Residential District) see Exhibit "A" for
WHEREAS, the St. Tammany Parish Council and	has held its public hearing in accordance with law;
	has found it necessary for the purpose of protecting designate the above described property as A-4A
THE PARISH OF ST. TAMMANY HEREBY (	ORDAINS, in regular session convened that:
SECTION I: The zoning classification of the above described property is hereby changed from its present A-4 (Single-Family Residential District) to an A-4A (Single-Family Residential District).	
SECTION II: The official zoning map of the Pa to incorporate the zoning reclassification specified in	rish of St. Tammany shall be and is hereby amended in Section I hereof.
REPEAL: All ordinances or parts of Ordinance	s in conflict herewith are hereby repealed.
· · · · · · · · · · · · · · · · · · ·	nance shall be held to be invalid, such invalidity shall en effect without the invalid provision and to this end d to be severable.
EFFECTIVE DATE: This Ordinance shall beco	me effective fifteen (15) days after adoption.
MOVED FOR ADOPTION BY:	SECONDED BY:
WHEREUPON THIS ORDINANCE WAS SUBMITTED TO A VOTE AND RESULTED IN THE FOLLOWING:	
YEAS:	

NAYS: \_\_\_\_\_

ABSTAIN:
ABSENT:
THIS ORDINANCE WAS DECLARED DULY ADOPTED AT A REGULAR MEETING OF THE PARISH COUNCIL ON THE $\underline{1}$ DAY OF $\underline{\text{MARCH}}$ , $\underline{2012}$ ; AND BECOMES ORDINANCE COUNCIL SERIES NO
MARTIN W. GOULD, JR., COUNCIL CHAIRMAN
ATTEST:
THERESA L. FORD, COUNCIL CLERK
PATRICIA P. BRISTER, PARISH PRESIDENT
Published Introduction: <u>FEBRUARY16</u> , <u>2012</u>
Published Adoption:
Delivered to Parish President:, 2012 at
Returned to Council Clerk:, <u>2012</u> at

## **EXHIBIT "A"**

## ZC11-12-099

All that certain parcel of ground situated in Square 261, Town of Mandeville, St. Tammany Parish, Louisiana and more fully described as follows:

Commence from the intersection of the Westerly right of way line of Foy Street and Northerly right of way line of Labarre Street and go along said right of way of Labarre Street North 59 degrees 43 minutes 03 seconds West, a distance of 212.9 feet to the Point of Beginning.

From the Point of Beginning continue along said right of way North 59 degrees 43 minutes 03 seconds West, a distance of 79.84 feet; thence leave said right of way and go North 29 degrees 59 minutes 34 seconds East, a distance of 219.61 feet; thence go South 60 degrees 00 minutes 00 seconds East, a distance of 79.86 feet; thence go South 30 degrees 00 minutes 00 seconds West, a distance of 220.00 feet back to the Point of Beginning.

Said parcel contains 17,551 square feet of ground more or less.

**CASE NO.:** 

ZC11-12-099 Joetta K. Goss

**PETITIONER:** 

**OWNER:** 

Joetta K. Goss

**REQUESTED CHANGE:** 

From A-4 (Single-Family Residential District) to A-4A (Single-Family Residential District)

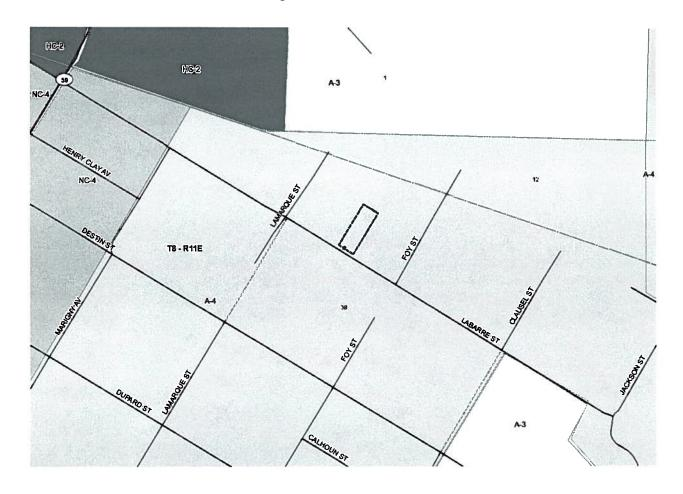
**LOCATION:** 

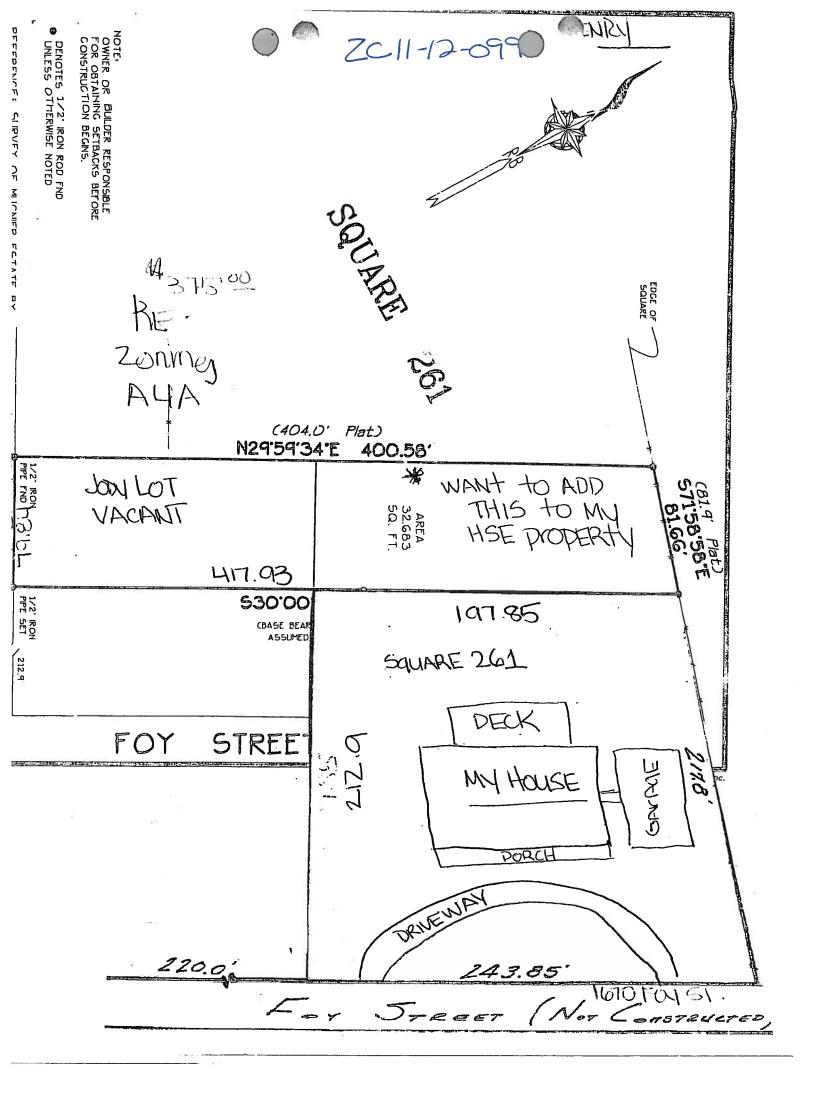
Parcel located on the east side of Labarre Street, north of Foy Street, in Square 261, Town of Mandeville; S38, T8S, R11E; Ward 4, District

10

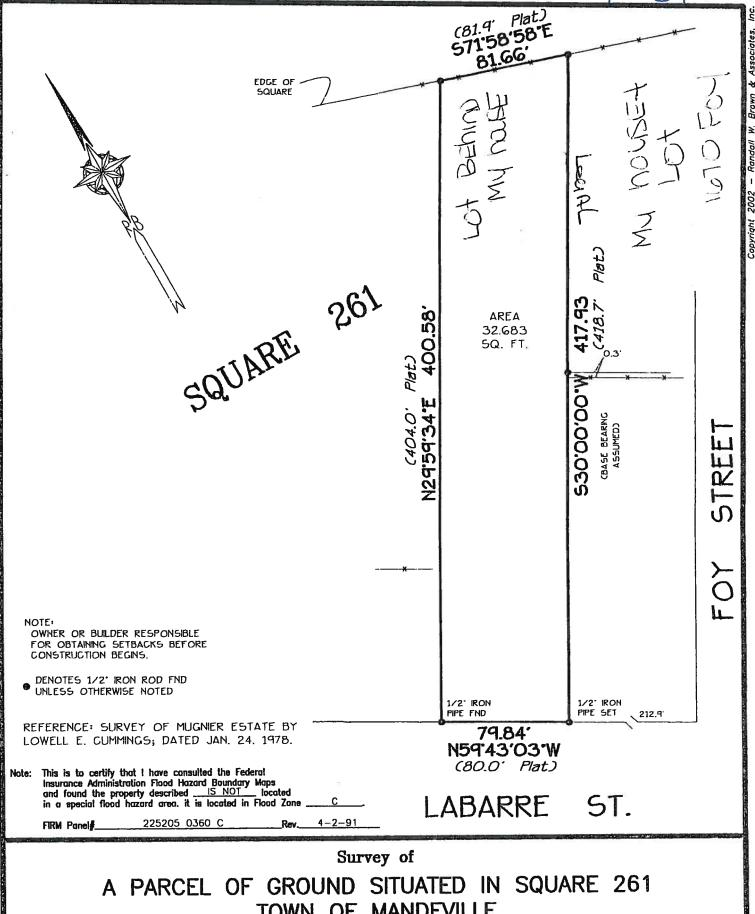
**SIZE:** 

17,551 sq.ft.





2011-12-099




A PARCEL OF GROUND SITUATED IN SQUARE 261
TOWN OF MANDEVILLE
ST. TAMMANY PARISH, LOUISIANA
FOR

JOETTA K, GOSS RESOURCE BANK; MAHONY TITLE SERVICES, L.L.C.

THE SERVITUDES AND RESTRICTIONS SHOWN ON THIS SURVEY ARE LIMITED TO THOSE SET FORTH IN THE DESCRIPTION FURNISHED US AND THERE IS NO REPRESENTATION THAT ALL APPLICABLE SERVITUDES AND RESTRICTIONS ARE SHOWN HEREON. THE SURVEYOR HAS MADE NO TITLED SEARCH FOR THIS SURVEY

SURVEYED IN ACCORDANCE WITH THE LOUISIANA "MINIMUM STANDARDS FOR PROPERTY BOUNDARY SURVEYS" FOR A CLASS\_\_C\_SURVEY.



LA Registration No. 04586

Randall W. Brown & Associates, Inc.

Professional Land Surveyors
Planners • Consultants

228 W. Causeway App. Mandeville, LA 70448 (985) 624-5368 FAX (985) 624-5309

Date: AUGUST 21, 2002 Survey No. 02719

Scale: 1"=60'± Drawn By: M.F.H. Revised: urveyShared\02survey\02719.dwg